Papamoa/Mt Maunganui/Te Puke Commuter Cycle Routes FINAL October 2022

One of the key parts of the multi-modal transport solution Also linked into Tsunami Escape route networks Part of the tourist cycle way from Waihi to Rotorua



One of the key parts of the future multi-modal transport solution Also linked with Tsunami Escape route networks Part of the tourist cycle way from Waihi to Rotorua

The future transportation solution is multimodal, some will drive, some will bus, some will bike, scooter and some will walk. You will pick which is best for you. The future is here NOW!

In Tauranga there are not these options for everyone and there are no commuter cycleways from Papamoa to anywhere. Papamoa is flat and suitable for cycleways, especially with the growing numbers of e-bikes.

This is a proposal for a network of cycleways, mostly it uses land which is readily available and travels in the most direct route.

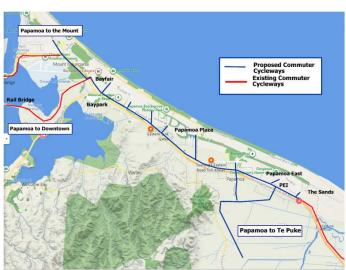
Now all we need is the will from the government, council and community, and of course some finance.

The commuter cycle routes are between

Papamoa to Mt Maunganui

Papamoa to Te Puke

Papamoa to Downtown



One of the key parts of the future multi-modal transport solution Also linked with Tsunami Escape route networks Part of the tourist cycle way from Waihi to Rotorua

A highway which will be independent of the major roads.

Not on the sides of the road. Completely separate. Safe.

No lanes taken away from roads.

Travel times will be faster, less stopping at road intersections.

Distances are within easy range of E bikes

Link with existing tsunami escape route paths for pedestrians and cyclists

Easy access to/from Papamoa residential areas



One of the key parts of the multi-modal transport solution

Papamoa East Interchange towards Parton Rd bridge





USING PAPAMOA EASTERN INTERCHANGE TO CONNECT TO BELL RD FOR PAPAMOA TO TE PUKE COMMUTERS. UNDERPASS/TUNNEL THROUGH THE EMBANKMENT FOR CYCLEWAY. TSUNAMI ESCAPE ROUTE OVER PEI TOWARDS PAPAMOA HILLS

One of the key parts of the multi-modal transport solution & tsunami escape routes Parton Rd bridge

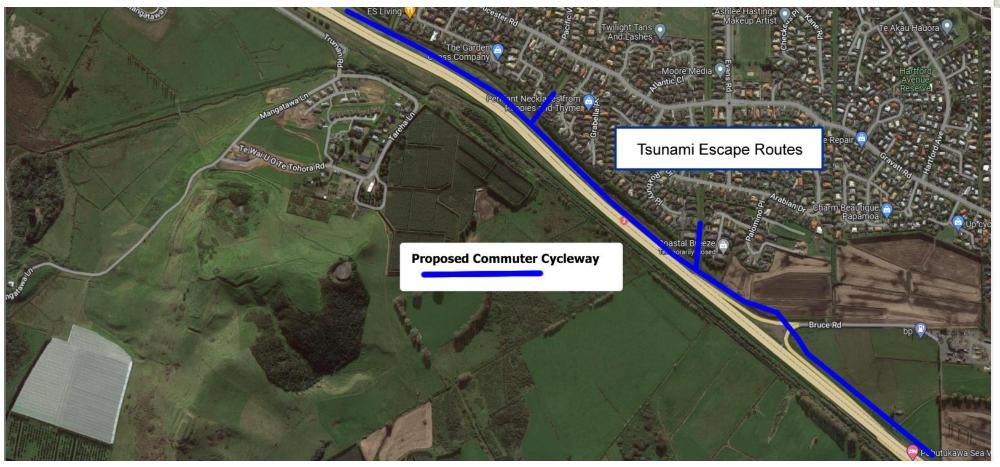




ROUTE TO DOWNTOWN/MOUNT WITH LINKS TO PARTON RD. BUILD TUNNEL THRU EMBANKMENT. CYCLEWAY OVER BRIDGE TO TE PUKE. CAN LINK UP WITH CYCLE WAY DOWN RAIL CORRIDOR TO TE PUKE

One of the key parts of the multi-modal transport solution & tsunami escape routes From Parton Rd bridge towards Domain Rd off/on ramps





TO DOWNTOWN/MOUNT. AT GRADE SIGNALISED CROSSING AT DOMAIN/TARA RD ROUNDABOUT OR AN UNDERPASS/OVERPASS. CONNECTION TO DOMAIN RD WITH CYCLE LANE ON DOMAIN RD TO PAPAMOA CENTRE. OVERBRIDGE FOR TSUNAMI ESCAPE ROUTE TO WELCOME BAY RD

One of the key parts of the multi-modal transport solution & tsunami escape routes From Domain Rd towards BP service centre

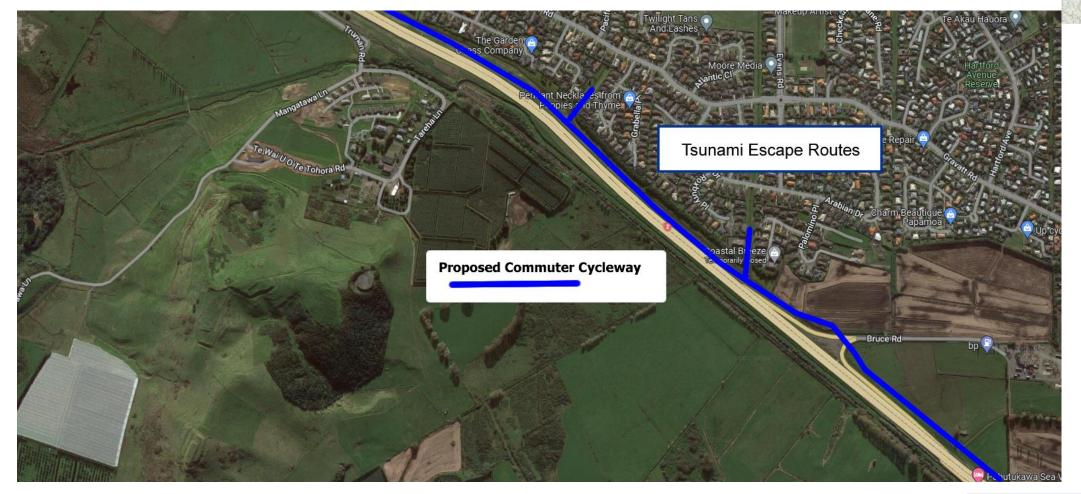




TO DOWNTOWN/MOUNT. LINKS THRU TO GAVATT RD, USING GRASSED AREA BESIDE TEL. TSUNAMI ESCAPE ROUTES LINKED.

One of the key parts of the multi-modal transport solution & tsunami escape routes

From BP service centre towards Sandhurst Rd overbridge



TO DOWNTOWN/MOUNT. USING GRASSED AREA, AT GRADE CROSSING WITH BRUCE RD, FINGER LINKS TO HOUSING USING GRASSED STORMWATER AREAS, CONNECT UP WITH THE TSUNAMI BRIDGES TSUNAMI ESCAPE ROUTES LINKED

One of the key parts of the multi-modal transport solution & tsunami escape routes From Sandhurst Rd towards Baypark intersection



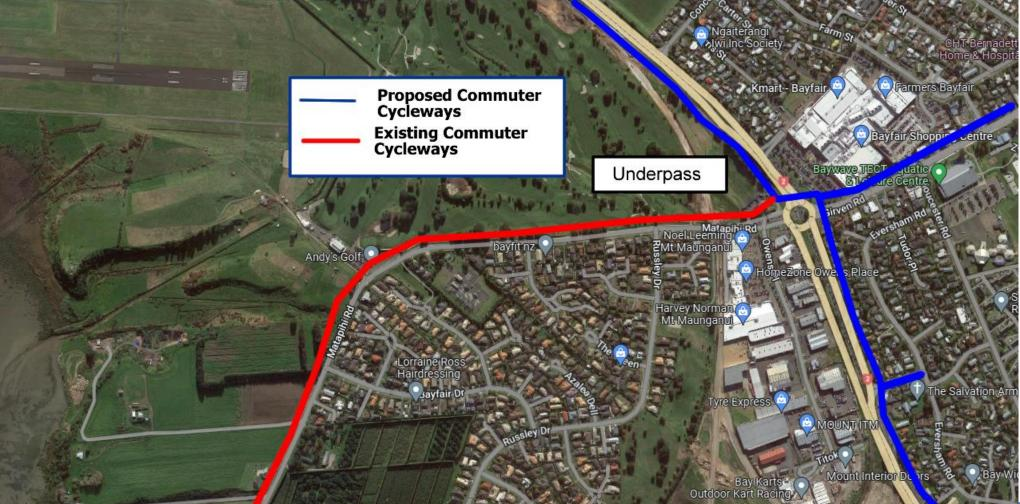


Eastern Corridor Alliance

TO DOWNTOWN/MOUNT. UNDERPASS THRU SANDHURST BRIDGE EMBANKMENT. CONNECTION TO TRUMAN LANE. THEN CONNECT WITH EXISTING ROAD FOR A SECTION TOWARDS BAYFAIR

One of the key parts of the multi-modal transport solution & tsunami escape routes

From Baypark to Bayfair Shopping Centre/Girven Rd intersections

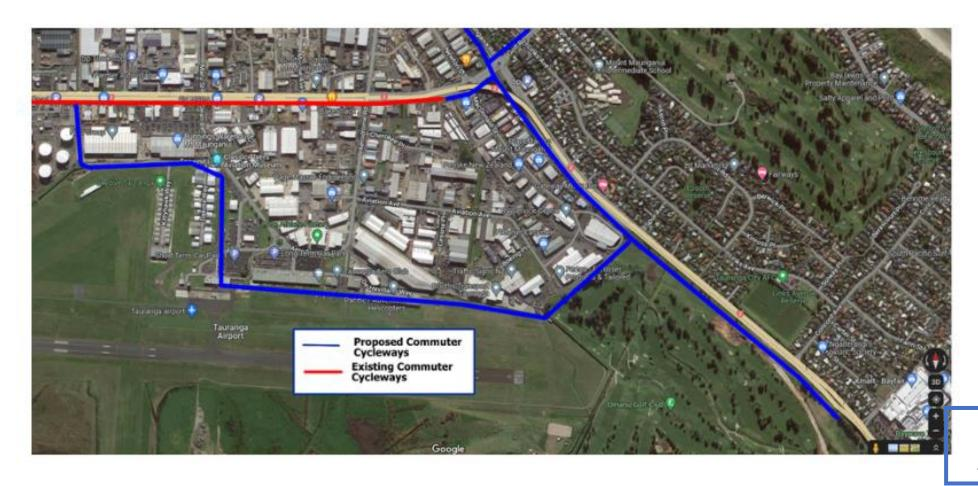




Cross Girven Rd by signalised crossing, use Underpass to cross SH2 and then use Matapihi Rd link to downtown or use NEW TCC cycle lanes alongside golf course to Hewletts Rd and Mount.

One of the key parts of the multi-modal transport solution & tsunami escape routes From Bayfair intersection to Hewletts Rd and the Mount.





One of the key parts of the multi-modal transport solution & tsunami escape routes From BP service centre towards Sandhurst Rd overbridge

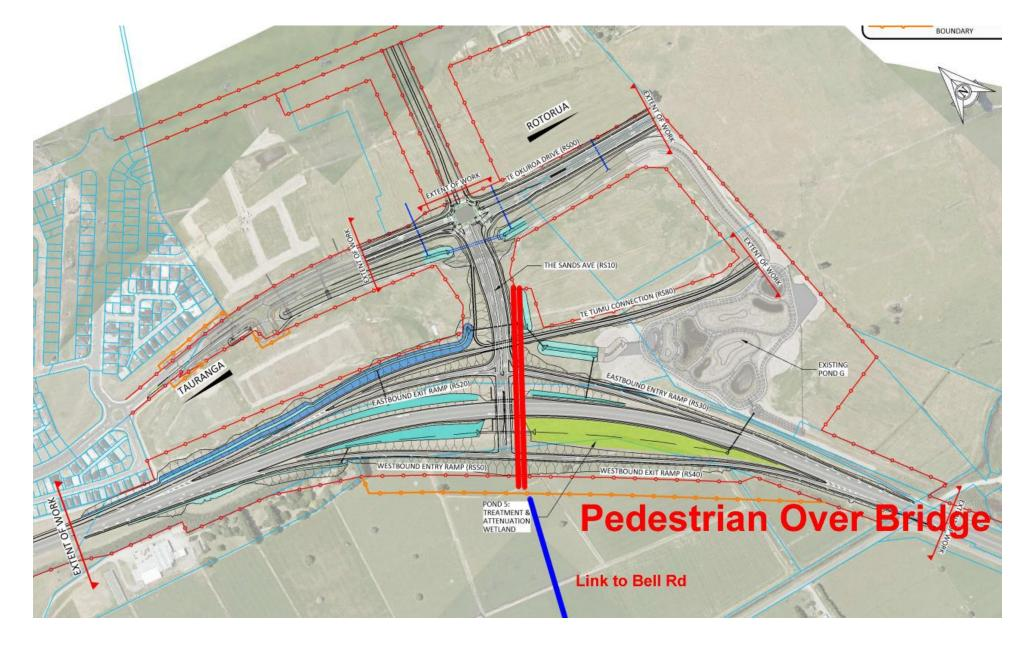




Urgent Items: July 2022

Design underpass/tunnel into the embankment of the Papamoa Eastern Interchange for the cycleway

Pedestrian/Cycle route across Papamoa East Interchange bridge



Papamoa East Interchange Base Layout from TCC with bridge overlay

